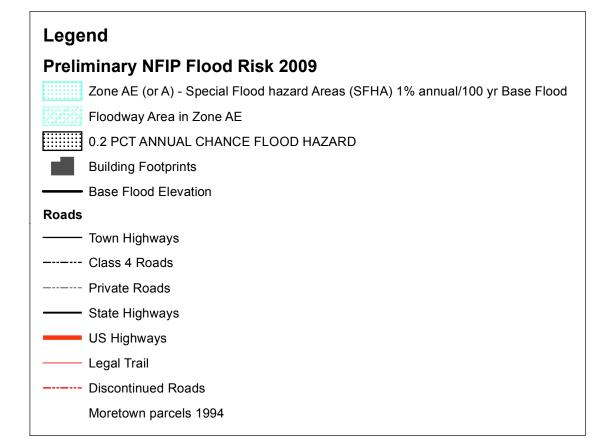
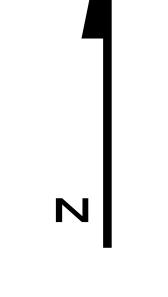


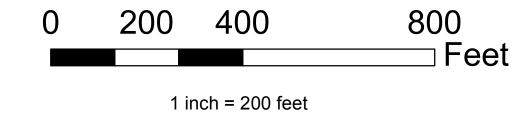
Moretown Flood Plain Map

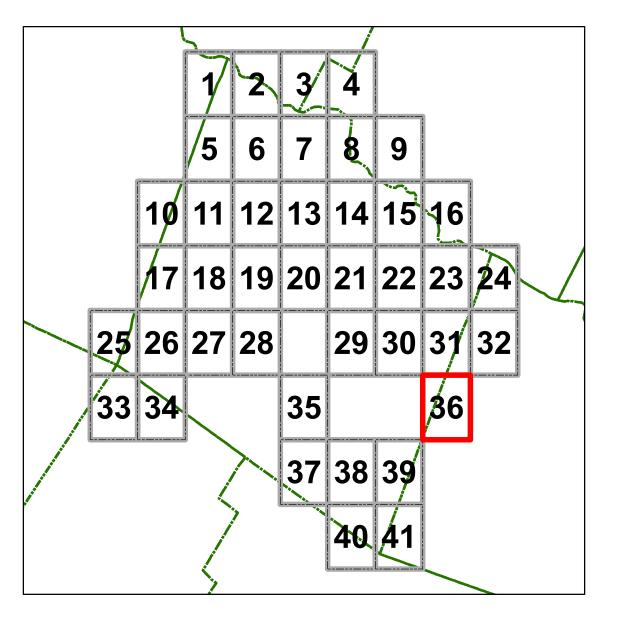
Map Number 36

Building Footprints created based on 1998 aerial photos. Aerial photos shown on map were updated in 2006/07. Due to the difference in years building may be missing.









Map created 9/6/11 by CVRPC N:/Towns/Moretown/MoretownFloodMap_village

Data is only as accurate as the original sources.
This map is for planning purposes only.
This map may contain errors and omissions.

