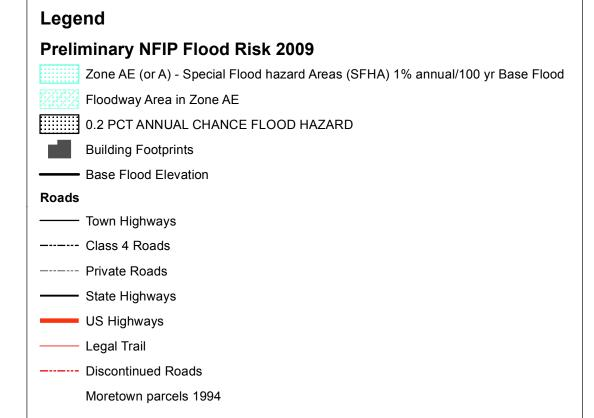
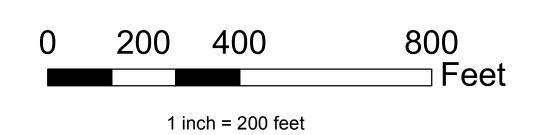


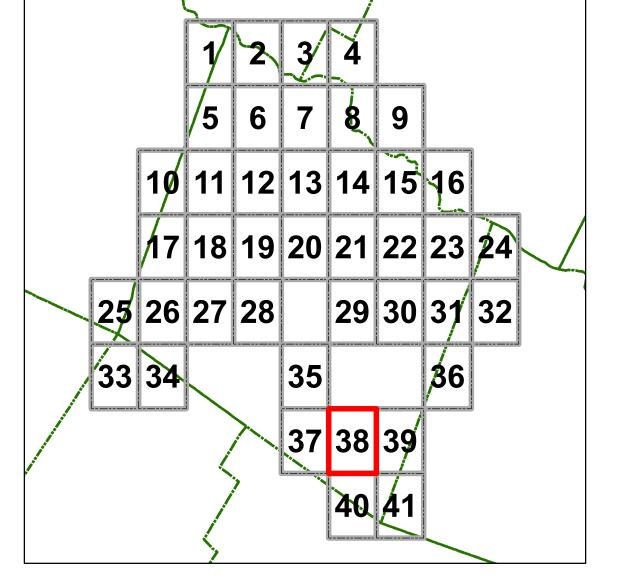
Moretown Flood Plain Map

Map Number 38

Building Footprints created based on 1998 aerial photos. Aerial photos shown on map were updated in 2006/07. Due to the difference in years building may be missing.







Map created 9/6/11 by CVRPC N:/Towns/Moretown/MoretownFloodMap_village

Data is only as accurate as the original sources.

This map is for planning purposes only.

This map may contain errors and omissions.

